
Bathing water country factsheet

Latvia

May 2024









Bathing water quality in the season of 2023

Latvia

Under the provisions of the <u>Bathing Water Directive</u>, about 22 thousand bathing waters are monitored in Europe each season. The monitoring data and other information regarding bathing water management are reported to the European Environment Agency by 29 reporting countries in Europe, to be assessed for the annual European report and more detailed national reports.

1. BWD reporting in the season of 2023

Bathing waters in the season 2023	g waters in the season 2023		Bathing water quality in the season of 2023			
Total reported	59	Excellent	44 (74.6%)			
Coastal	33	Good	9 (15.3%)			
Inland	26	Sufficient	2 (3.4%)			
		Poor	1 (1.7%)			
First identified in 2023	1	Not classified	3 (5.1%)			
Delisted in 2023	0					
Total reported samples	320					

The bathing waters are quality classified according to the two microbiological parameters (*Escherichia coli* and intestinal enterococci) defined in the Bathing Water Directive. 93.2% of all reported bathing waters (includes those that could not be quality classified due to lack of samples) are in line with the minimum quality standards of the Directive, thus classified "sufficient" or better.

More information at the **national bathing water portal:** https://www.vi.gov.lv/lv/peldudens

2. BWD monitoring

Each bathing water that is identified by the reporting country needs to have a monitoring calendar established before the bathing season. The monitoring calendar requirements can be summarised as follows: (1) a preseason sample is to be taken shortly before the start of each bathing season; (2) no fewer than four (alternatively, three for specific cases) samples are to be taken and analysed per bathing season; and (3) an interval between sampling dates never exceeds one month.

From the reported data, the assessment also designates effective implementation of the monitoring calendar (Table 1).

Table 1: Bathing waters in 2023 according to implementation of the monitoring calendar

	Count	Share of total [%]
Monitoring calendar implemented All monitoring calendar conditions listed above are implemented at the bathing water.	59	100.0%
Monitoring calendar not implemented Not all monitoring calendar conditions listed above are implemented at the bathing water. It may be quality-classified if enough samples are available in the last assessment period.	0	0.0%

In addition to the monitoring calendar, management specifics of the last assessment period of four years are also assessed. The status primarily indicates whether the complete dataset of four seasons is available, but also points out the reasons as to why the bathing waters do not have the complete last assessment period dataset. The latter may indicate developing conditions at the site – most importantly, whether the bathing water has been newly identified within the period, or any changes have occurred that are likely to affect the classification of the bathing water.

Table 2: Management specifics in the last assessment period of 2020–2023

	Count	Share of total [%]
Continuously monitored A bathing water has been monitored in each bathing season of the last assessment period.	55	93.2%
Newly identified A bathing water was identified for the first time within the last assessment period. Such status is assigned for full four years after reported.	3	5.1%
Quality changes A bathing water was subject to changes described in BWD Art. 4.4 within the last assessment period. Such status is assigned for full four years after reported.	0	0.0%
Monitoring gap A bathing water was not monitored for at least one season in the last assessment period. No quality classification is made if not enough samples are reported for the most recent season.	1	1.7%

3. Bathing water quality

3.1 Coastal bathing waters

Coastal bathing waters are situated on the sea or transitional water coastline, with respective parameter thresholds defined in Annex I of the Directive. They are subject to more strict thresholds than the inland bathing waters. The quality trend is shown in Figure 1. Number of bathing waters by quality class for the last assessment period 2020–2023 is given in Annex I.

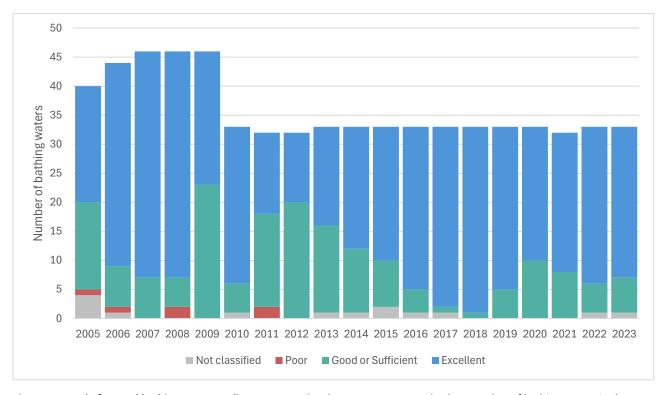


Figure 1: Trend of coastal bathing water quality. Notes: Each column represents an absolute number of bathing waters in the season. Quality classes "good" and "sufficient" are merged for comparability with the classification of the preceding Bathing Water Directive 76/160/EEC.



3.2 Inland bathing waters

Inland bathing waters are situated at rivers and lakes, featuring fresh water and with respective parameter thresholds defined in Annex I of the Directive. The quality trend is shown in Figure 2. Number of bathing waters by quality class for the last assessment period 2020–2023 is given in Annex I.

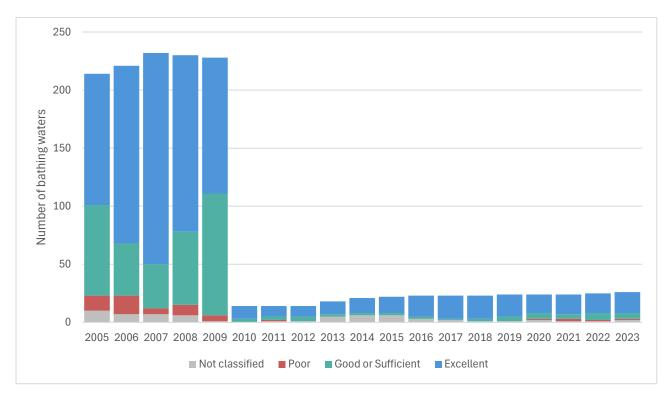


Figure 2: Trend of inland bathing water quality. Notes: Each column represents an absolute number of bathing waters in the season. Quality classes "good" and "sufficient" are merged for comparability with the classification of the preceding Bathing Water Directive 76/160/EEC.



Annex I Bathing water quality in 2020–2023

Table 3: Bathing water quality by water category and season

		Total	LACCHETT		Good		Sufficient		Poor		Not classified	
	number of bathing waters		Count	%	Count	%	Count	%	Count	%	Count	%
Coastal	2020	33	23	69.7%	10	30.3%	0	0.0%	0	0.0%	0	0.0%
	2021	32	24	75.0%	6	18.8%	2	6.3%	0	0.0%	0	0.0%
	2022	33	27	81.8%	4	12.1%	1	3.0%	0	0.0%	1	3.0%
	2023	33	26	78.8%	5	15.2%	1	3.0%	0	0.0%	1	3.0%
Inland	2020	24	16	66.7%	4	16.7%	1	4.2%	1	4.2%	2	8.3%
	2021	24	17	70.8%	3	12.5%	1	4.2%	2	8.3%	1	4.2%
	2022	25	17	68.0%	5	20.0%	1	4.0%	1	4.0%	1	4.0%
	2023	26	18	69.2%	4	15.4%	1	3.8%	1	3.8%	2	7.7%
Total	2020	57	39	68.4%	14	24.6%	1	1.8%	1	1.8%	2	3.5%
	2021	56	41	73.2%	9	16.1%	3	5.4%	2	3.6%	1	1.8%
	2022	58	44	75.9%	9	15.5%	2	3.4%	1	1.7%	2	3.4%
	2023	59	44	74.6%	9	15.3%	2	3.4%	1	1.7%	3	5.1%

Note: Percentages may not total to 100 due to rounding.



Annex II Bathing water quality map

Map 1: Bathing waters reported during the 2023 bathing season in Latvia



Source: National boundaries: EEA; Large rivers and lakes: EEA, WFD Article 3; Bathing waters data and coordinates: Latvian authorities; Digital Elevation Model over Europe (EU-DEM): EEA.